
# Urban Land SPRINGFIELD, MA Technical Assistance Panel (TAP)



#### Mission

To provide leadership in the responsible use of land and in creating and sustaining thriving communities worldwide.

ULI is a non-advocacy research and education institution with over 35,000 members worldwide representing the entire spectrum of land use and real estate development disciplines, working in private enterprise and public service.

#### ULI at the local level

•1,100 Members—developers, architects, planners, public officials, financiers, students, etc.

#### Emphasis on sharing best practices and providing outreach to community

- Over 2,000 attendees last year
- Urban Marketplace
- UrbanPlan High School Program
- Technical Assistance Panels
- Trends in Real Estate Conference

# ULI Urban Land Technical Assistance Panels (TAPs)

The City of Springfield requested that ULI Boston conduct a TAP to examine the short- and longterm development potential of two riverfront parcels and how to improve the connections of the riverfront to various attractions and nearby neighborhoods

ULI Boston is committed to supporting the communities of New England in making sound land use decisions and creating better places. A Technical Assistance Panel (TAP) brings together of a group of ULI members with a range of professional expertise to provide focused, collaborative consultation to a local government or qualifying non-profit organization.

#### This TAP

- Sponsored by the City of Springfield
- This panel looked at the full range of options from an unbiased perspective.
- Panelists include experts in the fields of architecture, development, construction, engineering, planning, and landscape architecture
- Panelists have donated their time
- Final Deliverable Written report (within 6 weeks) will be available at http://boston.uli.org



#### **TAP Co-Chairs**

Lynn Carlton – Sasaki Associates Steve Heikin – ICON architecture

#### **TAP Panelists**

Jason Barosso – Tighe and Bond, Inc. Joel Breuer – Breuer Property Group Nancy Denig – Denig Design Associates Doug Landry – VHB Arthur Jemison – GLC Development John Rufo - Arrowstreet

Caitlin Bowler – TAP Writer Michelle Landers – ULI Boston Manager Stephanie Wasser – ULI Boston Executive Director

### Panel interviewed stakeholders today including:

- Riverfront Property Owners
- Commercial Abutters
- City Officials
- City Staff
- City Residents
- Park Users



### Findings Agenda

- Thematic Framework (Issues and Goals)
- Long Term Vision
  - 1. Downtown Riverfront
  - 2. Hall of Fame TOD
  - 3. Southern Riverfront
- Short Term Priorities
- Questions?



### Perception

Marketing, image, safety, identity

## Connection

City, water, bikeway, neighbors, trains

## Attraction

 Basketball Hall of Fame, "Hoops," Boathouse

### Animation

- Programming– festivals, music, dining
- Institutional tenant/partner; TOD Housing

### Recreation

Leisure, boating, skating, seasonal

### Destination

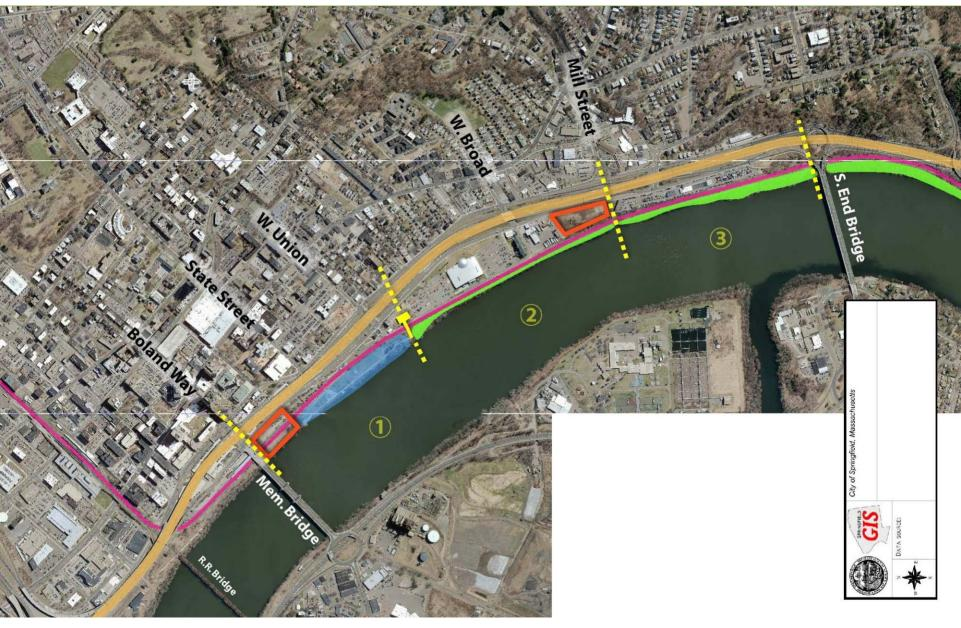
 Locals to water; Regional "Hoop"; Intimate park / social spaces



- The study area has been divided into the following sections:
- 1. Downtown Waterfront
- 2. Hall of Fame Transit Oriented Development (TOD)
- 3. Southern Riverfront



# Urban Land Site and Context Analysis



# ULI Urban Land Section 1 – Downtown Riverfront

#### <u>Tower</u>

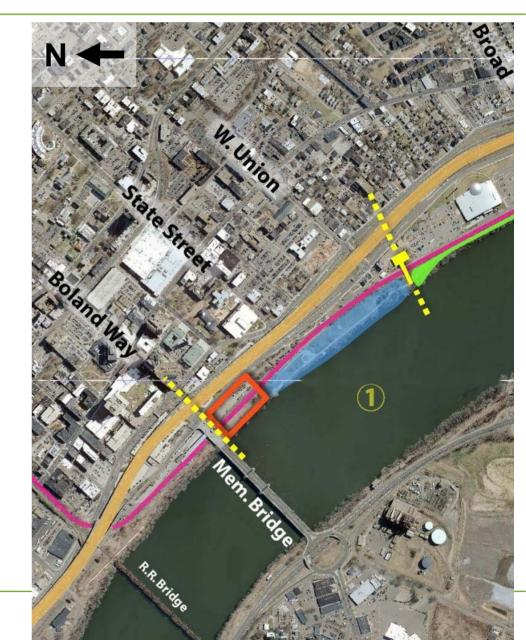
- Higher density market-rate residential
- Signature tower with downtown and riverfront views
- 1 & 2 bedroom flats

#### **Riverfront Park**

- Continuous Public Access / Bike Pedestrian Trail
- State Street Terminus Park
- Water feature / Skating Rink
- Riverfront Dining

#### Low-Rise Residential

Stacked duplexes facing river



## ULI Urban Land Section 1 – Downtown Riverfront

#### <u>Tower</u>

- Higher density market-rate residential
- Signature tower with downtown and riverfront views
- 1 & 2 bedroom flats

#### **Riverfront Park**

- Continuous Public Access / Bike Pedestrian Trail
- State Street Terminus Park
- Water feature / Skating Rink
- Riverfront Dining

#### Low-Rise Residential

Stacked duplexes facing river



# **Riverfront Park**



Civic plaza surrounded by low rise housing and retail

Addison Park, Texas Sasaki Associates

# **Riverfront Park**



Civic plaza surrounded by low rise housing and retail

Addison Park, Texas Sasaki Associates

# Riverfront Park



Festival Plaza transforms into winter time ice skating rink

Reston, VA Sasaki Associates

# **Riverfront Lofts**



4 story housing fronting onto a bike path

# **Riverfront Housing**



Low rise housing fronting onto river promenade

Greenville, SC

## UII Urban Land Section 2 – Hall of Fame T.O.D

### Mixed-Use Redevelopment

- Sports academies
- Retail

## Commuter Rail Station

- Platform
- Mixed-Use Office / Retail
- Parking

## Connections to the Bike Path



# ULI Urban Land Section 2 – Hall of Fame T.O.D

### Mixed-Use Redevelopment

- Sports academies
- Retail

## Commuter Rail Station

- Platform
- Mixed-Use Office / Retail
- Parking

### Connections to the Bike Path



# Transit Oriented Development



Mid rise housing adjacent to commuter rail



Arbor Point at Woodlland Station, MA

# Urban Land Section 3 – Southern Riverfront

### **Residential**

• Townhouse development

## Open Space Nodes

Bike Trail Connection to
South End Bridge and Forest
Park



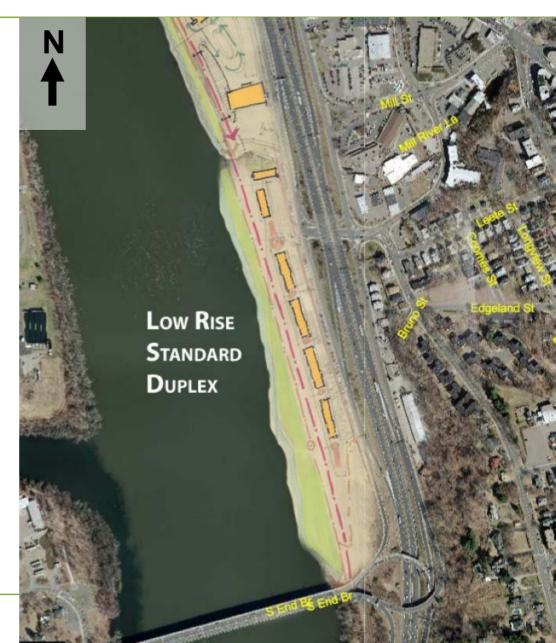
# Urban Land Section 3 – Southern Riverfront

### **Residential**

• Townhouse development

## **Open Space Nodes**

 Bike Trail Connection to South End Bridge and Forest Park





- 1. Way Finding / Signage
- 2. PR Campaign
- 3. River Vegetation Demolition / Rivers Edge Stabilization
- 4. Underpass Lighting / Installation / Art
- 5. Park Programming
- 6. Regional Efforts / Knowledge Corridor, Rail
- 7. Leasing / Proposals

# Wayfinding/Signage



Proper signage helps promote wayfinding

Alexandria, VA & Baton Rouge, LA Sasaki Associates

# **Underpass Design**



Design minimizes presence of highway overhead

# **Underpass Lighting**



Lighting brightens underpass

TransBay Terminal, San Francisco

# **Underpass Lighting**



Ground lighting brightens underpass

London, England

# **Underpass Lighting**



Lights and local art installations can enliven underpasses



